Date:30 August 2023Project No:LTC21220-ARevision:B

Ngai Tahu Property 115 Eureka Street, Aranui Attention: Simon Tucker



LandTech Consulting Ltd

Email: info@landtech.nz Postal: PO Box 119, Christchurch 8013

> Auckland Office: 09 930 9334 15C Paramount Drive, Henderson

Christchurch Office: 03 390 1371 11B Carlyle Street, Sydenham

www.landtech.nz

RE: SHALLOW SOIL TEST REPORT FUTURE RESIDENTIAL FOUNDATIONS LOT 30, 115 EUREKA STREET, ARANUI

1.0 Introduction & Background

LandTech Consulting Ltd (LandTech) were engaged by Ngai Tahu Property to carry out lot specific shallow soil testing at Lot 30, 115 Eureka Street, Aranui (the site). The purpose of the shallow soil testing is to confirm subsurface conditions and provide geotechnical recommendations with regards to future residential foundations within the site.

We previously investigated the underlying larger property, which this lot has been formed from, to support the corresponding Resource Consent for the subdivision. Our findings are presented in a report titled: *Geotechnical Investigation Report for Proposed Residential Subdivision 115 Eureka Street, Aranui,* project reference: LTC21220, Revision B, dated 13 September 2021.

LandTech has been retained to monitor earthworks and ground remediation for the subdivision site. As earthworks are ongoing across the wider subdivision site at the time of preparing this letter, we have yet to prepare an Earthworks Completion Report for the subdivision. However, earthworks were mostly completed at this particular lot, with the exception of potentially some additional minor topsoil spreading, prior to our current shallow soil testing and had been carried out to the appropriate engineering standards. This report is considered relevant for the ground conditions beneath the lot at the time of testing, and any additional earthworks (ie topsoil spreading) will need to be taken into account for excavation depths of future house foundations. Depths of foundation excavations presented later within this report may therefore need to be increased at the time of house construction should additional topsoil be placed after the date of our testing.

2.0 Shallow Soil Testing

LandTech investigated the site on 8 June 2023, conducting two hand augers with corresponding Scala Penetrometer tests (SPs) and two additional SPs. The locations of the hand auger and SPs were measured using inferred lot boundaries and are approximate only. The test locations are shown on our LandTech *Test Location Plan*, Drawing No. Lot 30/ TLP, attached to this report.

Soil types and conditions within the hand augers were logged by LandTech technical staff in accordance with New Zealand Geotechnical Society *Guideline for the Description of Soil and Rock for Engineering Purposes* (2005). The hand auger logs for each hole are attached.

Our SP testing was carried out in accordance with NZS 4402:1988, Test 6.5.2, *Dynamic Cone Penetrometer*. The SP results are also attached.

Topsoil was encountered within the hand augers from the ground surface to depths between 0.3m to 0.4m, which was typically a dark brown silty sand material. Engineered fill was encountered below the topsoil to the base of auger holes, which was a compacted greyish brown sand material. The hand augers were terminated at 1.2m depth below ground level to avoid damage to the geotextile layer which was installed at 1.5m depth below ground level. Groundwater was not encountered during testing.

As part of the subdivision earthworks, ground improvement consisting of a reinforced raft is being constructed across the site, which we observed the subgrade excavations for and monitored construction. The reinforced engineered fill raft comprises 250mm compacted sand layers, with a total thickness of 1200mm, capped with a minimum 300mm of topsoil. A layer of geotextile (AS410) was installed at the base of the engineered fill raft and three geogrid layers (Duragrid 40/40) were installed within it for reinforcement (at the base, 250mm, and 750mm).

SPs at each of the four locations returned results between 1 and 24 blows per 100mm penetration below the topsoil and within the engineered fill layer. SPs were terminated at 0.9m depth to confirm near surface bearing capacities, and to avoid damage to the geogrids and geotextile. In addition, the density of the engineered fill and bearing capacity of its underlying subgrade have been confirmed via extensive geotechnical inspection and fill compaction testing during subdivision earthworks.

SHALLOW SOIL TESTING REPORT LANDTECH CONSULTING LIMITED 30 AUGUST 2023 – REVISION B



3.0 Foundation Recommendations

From our previous investigation in support of the subdivision, we concluded that TC2 foundations in accordance with MBIE Guidelines (December 2012) may be used at this site following subdivision earthworks and ground remediation (reinforced engineered fill raft). Our current lot-specific shallow soil testing confirms such foundations remain appropriate. In particular, we confirm Option 4 enhanced slab foundations are required.

All foundations must be embedded to a minimum depth of 0.4m below ground level, where an Ultimate Bearing Capacity of 200kPa and a strength reduction factor of (ϕ s) 0.5 is available. Foundations excavations should expose engineered fill of appropriate bearing capacity. All topsoil and unsuitable materials should be removed below foundations and floor slab areas, and where required layers of compacted hardfill should be placed to the underside of foundations.

The external boundaries of the lot to the southeastern side, northeastern side, northwestern corner, and internal southwestern side by the driveway, are to the rear of a circa 0.6m tall retaining wall, which we understand has not been designed for surcharge loading from future housing within the lots. Should any building foundations, permanent earthworks, or additional retaining walls be constructed within 3.5 x wall height to the rear of the boundary retainer constructed during subdivision works, then these shall be subject to specific engineering design to make sure no undue surcharge is applied to the rear of the existing subdivision retaining wall.

4.0 Limitations

This shallow soil testing report has been prepared for our client, Ngai Tahu Property, to support foundation design and corresponding Building Consent applications for future housing within the corresponding lot. This report shall not be extrapolated for other nearby sites or used for any other purposes without the express approval of LandTech and our client.

The findings of this report are based on the results of testing conducted at point locations and within the agreed scope of works. Therefore, while we have attempted to conduct a thorough investigation of soils across the site, local subsurface conditions could vary from those used in our geotechnical model, as soils can vary naturally and due to previous human activities. LandTech has no control over and should not be held accountable for these variations. Should exposed soil conditions vary from those described herein, we request to be informed so that we may assess the continued applicability of our recommendations.

Our geotechnical investigation described in this report was confined to geotechnical aspects of the site only and did not involve an assessment for environmental contaminants. Our investigation and analyses

SHALLOW SOIL TESTING REPORT LANDTECH CONSULTING LIMITED 30 AUGUST 2023 – REVISION B



PAGE 4

have not taken into account possible fault rupture that may cause deformations and displacements of the ground directly below the site. These assessments are outside the scope of our geotechnical engagement.

If you have any queries regarding this report, please contact the undersigned at your convenience.

Yours faithfully, LandTech Consulting Limited

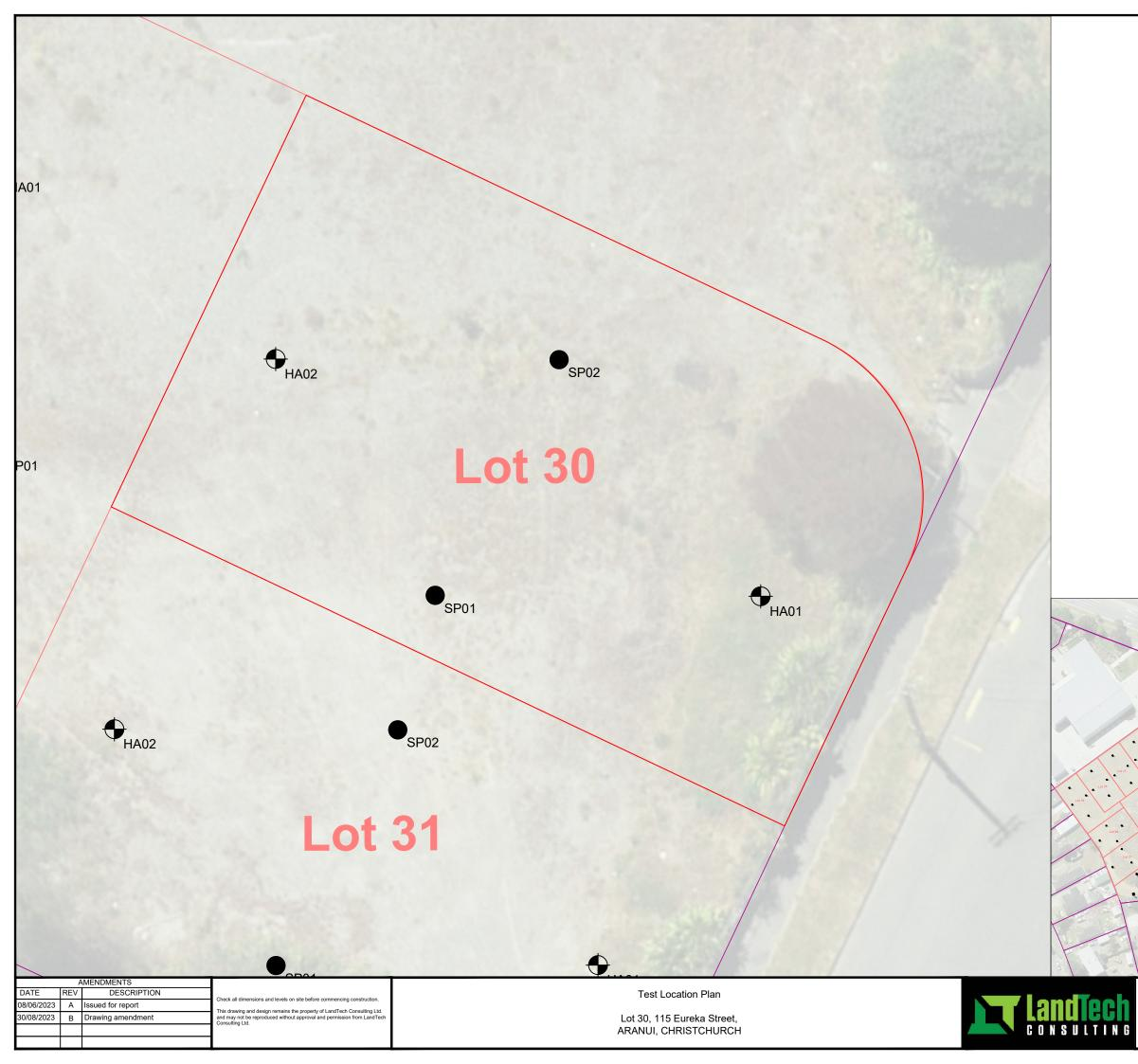
Prepared By: Remus Marchis – Engineering Geologist BSc (geology), PMEG

win

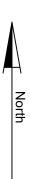
- Authorised By: Dwayne Wilson Director CMEngNZ, CPEng, IntPE(NZ)
- Attachments: Test Location Plan Test Results

SHALLOW SOIL TESTING REPORT LANDTECH CONSULTING LIMITED 30 AUGUST 2023 – REVISION B





<u>KEY:</u>	
	LandTech Consulting Ltd. augerhole locations, drilled 08 June 2023
• SP01	LandTech Consulting Ltd. DCP test location, tested 08 June 2023
	Proposed boundary
	Existing boundary



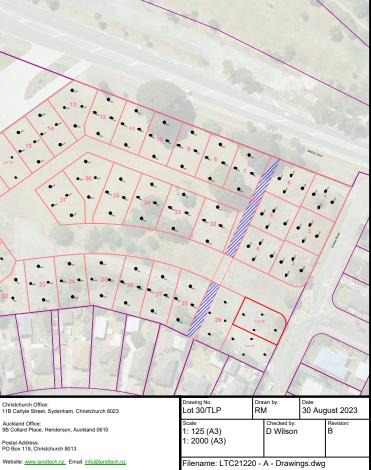
NOTES:

Locations of features approximate only

Original sheet size A3

Boundary information on this *Test Location Plan* adapted from LINZ website: www.data.linz.govt.nz (accessed 23 March 2023)

Location of proposed lot boundaries adapted from Davie Lovell-Smith drawing titled: Proposed Subdivision, dated May 2021



		and o N S U L	ech	-	Ngai Tahu I Lot Specific 115 Eureka	Testing	anui, Christchu	rch						 Aug	erhole Sheet			- HA01
Project Drill Typ Date Sta Date Fir	pe: arted:		Hand Auger -23			Coord Reduc Grour	dinates: ced Level: nd Conditions: ndwater Level	:	NZTM2000: 2.83m (LVD Near level, ⁻ Not Encoun)1937) Topsoil.	131.25	, N51829	039.14	Calibr Calibr	Vane I ation F ation D	actor:)ate:		RM
Ą	ê	Бо			De) ter	2	Shear	Strengt	Dvna		-	a) Pene	trometer
Stratigraphy	Depth (m)	Graphic Log	Soil description	in accordance w Engine		escription the Field Class NZ Geotechnic	ification and Descript al Society Inc, 2005	tion of So	il and Rock for	Groundwater Level (m)	Depth (m)	PeakRemo		Depth (m)	Blow Count		ala Blov 100n	v Count / nm
Topsoil / Fill		а	[TOPSOIL/F		ND, dark bro	wn, loose,	, moist, trace ro	otlets			-			-0.1 -0.2 -0.3 -0.4	1 1 3 4			
	0.5			um SAND,	greyish brov	vn, mediun	n dense, moist,	[ENG	INEERED	-	- 0.5 _ -	· · · · · · · · · · · · · · · · · · ·		-0.5 -0.6 -0.7 -0.8	6 6 7		•	
Engineered Fill	1.0		∑0.9m: GeoGri	d.							- - 1.0 -			-0.9	7		•	
						ugerhole: GET DEPT					-							
	- 1.5 _ -				[- 1.5 _ -							
	- 2.0 _										- 2.0 _							
	- 2.5 _ - -										- 2.5 _ - -							
Target dep		eved.										ance with the fo		nic Cone Pen	etrometer			
												uideline for Har		NZGS, Augu	st 2001			
			LandTech Consu	Iting Ltd: 11B C	arlyle Street, Syd	enham Christo	hurch, 8023			Ph: 03 39	0 1371			Email: info Website: v	@landtec vww.landt	h.nz ech.nz		

		and	Client: Ngai Tahu Property Project: Lot Specific Testing					No.: Lot 30 - HA02
Project N Drill Type Date Star Date Fini	No.: be: irted:		Address: 115 Eureka Street, Aranui, Christchurch 220-A Coordinates: NZTM2000 Hand Auger Reduced Level: 2.83m (LV 23 Ground Conditions: Near level,	D1937) Topsoil.		, N5182947.42	Sheet Logged By: Shear Vane N Calibration F Calibration D n-situ Field Testin	actor: ate:
hy	ê	Bo.	Description	ter (e	Shear Strength (kPa)	1	g e (Scala) Penetrometer
Stratigraphy	Depth (m)	Graphic Log	Soil description in accordance with Guideline for the Field Classification and Description of Soil and Rock for Engineering Purposes, NZ Geotechnical Society Inc, 2005	Groundwater Level (m)	Depth (m)	 Peak Remoulded 50 100 150 200 	Depth (m) Blow Count	Scala Blow Count / 100mm 0 5 10 15 2
Topsoil / Fill		2 2 2 2 2 2 2 2 2 2 2 2 2 2	Silty fine to medium SAND, dark brown, loose to medium dense, moist, [TOPSOIL/FILL].		-		-0.1 1 -0.2 2 -0.3 5	
	0.5_4		Fine to medium SAND, greyish brown, dense, moist, [ENGINEERED FILL].		- - 0.5 -		-0.4 10 -0.5 24 -0.6 11	
Engineered Fill					-		-0.7 9 -0.8 9 -0.9 9	•
			End of Augerhole: 1.2m	_	1.0 _			
	- 1.5 _ -		[TARGET DEPTH]		- 1.5 _ -			
:	- - 2.0 _ -				- 2.0 _			
:	- - 2.5 _				- - 2.5 _			
	-			In- eitri taeti	- -	appg with the following structure:		
Target depti	th achie	wed.		Scala Pene	trometer Te	ance with the following standards: sting: NZS 4402: 1988, Test 6.5.2, Dyn uideline for Hand Held Shear Vane Tes		
				onear Vane	i esting: G	uideline for Hand Held Shear Vane Tes	a, 14200, August 2001	

Generated with CORE-GS by Geroc - LandTech - Hand Auger / Test Pit - 12/06/2023 1:49:59 pm

		ndTech	Project:	Ngai Tahu Propert Lot Specific Testin	9										
				115 Eureka Street,	Aranui	, Christchurch									
	Coord	d Conditions: Nea inates: NZT	r level, Topsoil M2000 I	E 1576419.86 N 5182939.19	Gr Co	sted By: ound Conditio ordinates:	RM ons: Near lev NZTM20	000	E 1576424 N 5182947	l.16 7.44	Groun Coord	ted By: und Conditions: rdinates:	Gr Co	sted By: ound Conditions: oordinates:	
	Test D	oate: 08-J	un-23		Te	st Date:	08-Jun-:	23			Test D	t Date:	Te	st Date:	
DEPTH (m	(E) FUNCTION Hand SCALA PENETROMETER (Blows / 100mm)			SCALA PENETROMETER (Blows / 100mm) 도 진 약 적 약 약 도 약 약 약 단 약 약 약 약 약 약 약			DEPTH (m)	рата	SCALA PENETROMETER (Blows / 100mm) 도 진 또 적 또 또 또 또 또 또 또 또 또 또 또 또 또 또 또 또 또	DATA	SCALA PENETROMETER (E) (Blows / 100mm) (Blows / 100mm)				
- 0.2 - - 0.4 - - 0.6 - - 0.6 - - 0.8 - - 1.0 - - 1.0 - - 1.2 - - 1.4 - - 1.4 - - 1.4 - - 1.4 - - 1.4 - - 1.8 - - 1.8 - - 1.8 - - 1.8 - - 1.8 - - 1.9 - - 1.8 - - 1.8 - - 1.8 - - 1.9 - - 1.8 - 					1 1 3 7 8 6 7 6					- 0.2					
- -	-									2.4 2.6 2.8 2.8				-	2.4 2.6 2.8 2.8